OLEG YAMALOV

Trails of Carpathians

Hiking and Trekking in the Ukrainian Karpaty 80 Trails

In memory of Oleg Yamalov 1951 – 2017

Completion and Refinement by: Svetlana Yamalova

Folio Publishers Kharkiv, Ukraine 2019

CONTENTS

	Preface	6		
	Acknowledgments	10		
	How to Use this Guidebook	12		
	Marks and Abbreviations	14		
	Carpathian Mountains	15		
	Highest Summits of Carpathians by Countries of their Location	20		
	HIKING AND TREKKING ROUTES E1-E24 Eastern (Central) Cascade of the Ukrainian Carpathians			
E1	Latorytsky (Nyzhni Vorota) Pass – Serednyoveretsky Pass – Torunsky (Vyshkivsky) Pass	29		
E2	Train station Beskyd – Yavirnyk Mountain – Train station Lavochne	33		
E3	Train station Volovets – Pliy Mountain – Velyky Verh Mountain – Shypit waterfall – Village Podobovets	39		
E4	Urban-type settlement Volovets – Pliy Mountain – Velyky Verh Mountain – Stiy Mountain – Train station "1663 km"	45		
E5	Village Podobovets – Shypit waterfall – Velyky Verh Mountain – Stiy Mountain – Train station Vovchy	51		
E6	Train station Vovchy – Zeneva Mountain – Stiy Mountain – Velyky Verh Mountain – Urban-type settlement Volovets	57		
E7	Train station "1663 km" - Stiy Mountain - Velyky Verh Mountain - Temnatyk Mountain - Urban-type settlement Volovets	63		
E8	Village Bereznyky – Stiy Mountain – Train station "1663 km"	69		
E9	Village Nyzhny Bystry – Kuk Mountain – Pryslip Pass – Velyky Verh Mountain – Stiy Mountain – Train station "1663 km"	77		
E10	Torunsky Pass – Vyshkivsky Gorgan Mountain – Popadya Mountain – Grofa Mountain – Village Osmoloda	85		
E11	Torunsky Pass - Vyshkivsky Gorgan Mountain - Lake Synevyr – Village Lopushne	91		
E12	Torunsky Pass –Vyshkivsky Gorgan Mountain – Popadya Mountain - Bushtul Mountain – Village Ruska Mokra	97		
E13	Lake Synevyr – Vyshkivsky Gorgan Mountain – Village Lopushne – Ozerna Mountain – Village Synevyrska Polyana	103		
E14	Village Lopushne – Ozerna Mountain – Kamyanka Mountain – Synevyrsky Pass	109		
E15	Village Synevyrska Polyana – Velyka Gropa Mountain – Nehrovets Mountain – Darvayka Mountain – Village Kolochava	115		
E16	Village Kolochava – Strymba Mountain – Darvayka Mountain – Village Kolochava	121		
E17	Village Kolochava – Syhlyansky Mountain – Gropa Mountain - Klymova Mountain – Urban-type settlement Ust-Chorna	127		
E18	Village Osmoloda – Popadya Mountain – Parenky Mountain – Grofa Mountain – Village Osmoloda	133		
E19	Village Osmoloda – Popadya Mountain – Bushtul Mountain – Kinets Gorganu Mountain – Village Bystrytsya	141		
E20	Village Osmoloda – Vysoka Mountain – Ihrovets Mountain – Borevka Pass – Village Osmoloda	147		
E21	Village Osmoloda – Vysoka Mountain – Ihrovets Mountain – Village Stara Huta	153		
E22	Village Myslivka – Gorgan-Ilemsky Mountain – Yayko-Ilemske Mountain – Village Myslivka	159		
E23	Village Myslivka – Gorgan-Ilemsky Mountain – Alpine meadow Mshana – Village Osmoloda	165		
E24	Village Myslivka – Apline meadow Mshana – Yayko-Ilemske Mountain – Moloda Mountain – Village Osmoloda	171		

HIKING AND TREKKING ROUTES N1-N20 North-Western Cascade of the Ukrainian Carpathians					
N1	Uzhotsky Pass – Drohobytsky Kamin Mountain – Velyky Verh Mountain – Pikuy Mountain – Nyzhni Vorota Pass	181			
N2	Village Scherbovets – Pikuy Mountain – Nondag Mountain – Velyky Verh Mountain – Rusky Put Pass – Starostyna Mountain – Drohobytsky Kamin Mountain – Village Uzhok	187			
N3	Urban-Type Settlement Zhdeniyevo – Village Scherbovets – Pikuy Mountain – Village Bilasovytsya	191			
N4	Village Lumshory – Polonyna Runa Mountain – Hostra Hora Mountain – Urban-type settlement Zhdeniyevo	199			
N5	Village Lumshory – Mala Holytsya Mountain – Lyutyanska Holytsya Mountain – Village Lumshory	203			
N6	Village Lumshory – Polonyna Runa Mountain – Lyutyanska Holytsya Mountain – Village Lyuta	209			
N7	Village Lumshory –Polonyna Runa Mountain – Voyevodyn waterfall – Village Poroshkovo	213			
N8	Village Lumshory – Mala Holytsya Mountain – Velyky Rozhdaniv Ridge - Yavirnyk Mountain–Village Sil	219			
N9	Village Sil – Yavirnyk Mountain – Village Chornoholova – Village Bukivtsyovo – Village Lumshory	223			
N10	Urban-type settlement Velyky Berezny – Yavirnyk Mountain – Krasiya Mountain – Village Vyshka	229			
N11	Urban-type settlement Velyky Berezny – Yavirnyk Mountain – Borsuk Mountain – Village Lyuta – Lyutyanska Holytsya Mountain – Village Lumshory	235			
N12	Polonyna Kuna Mountain – Village Lumshory	239			
N13	Tourist center "Dubovy Hai" – Chorni Mlaky Gorge – Knyahynyansky Meteorite, Village Knyahynya – Village Sil	243			
	Village Dubrynychy – Skala Mountain – Plishka Mountain – Village Kamyanytsya	249			
	Village Kamyanytsya – Plishka Mountain – Skala Mountain – Town of Perechyn	253			
	Village Nevytske – Antalovetska Polyana Mountain - Sokolych Mountain – Town of Perechyn	259			
	Village Antalovtsi – Makovytsya Mountain – Synatoriya Ridge – Village Simer	265			
	Town of Skole – Parashka Mountain – Village Korchyn	269			
N19	Village Korchyn – Dzal Mountain – Parashka Mountain – Kzhyvy Verh Mountain – Perekop Mountain – Village Korostiv	275			
N20	Town of Skole – Lopata Mountain – Village Kamyanka – Village Dubyna	279			
	HIKING AND TREKKING ROUTES S1-S36				
	Southern Cascade of the Ukrainian Carpathians				
S 1	Village Ruska Mokra – Mala Keputa Mountain – Kinets Gorganu Mountain – Tavpishyrka Ridge – Village Bystrytsya	289			
S2	Village Stara Huta– Ihrovets Mountain– Velyka Syvulya Mountain – Mala Syvulya Mountain – Tavpishyrka Ridge –Village Bystrytsya	297			
S 3	Village Bystrytsya – Legionnaires' Pass – Bratkivska Mountain –Chorna Kleva Mountain – Dovha Mountain – Yablunytsky Pass	303			
S4	Village Bystrytsya – Pantyr Mountain – Bratkivska Mountain – Tataruka Mountain – Troyaska Mountain – Svydovets Ridge – Blyznytsya Mountain – Village Trostyanets	311			
S5	Village Bystrytsya – Tavpyshyrka Ridge – Mala Syvulya Mountain – Velyka Syvulya Mountain – Ihrovets Mountain – Village Osmoloda	317			
S 6	Village Bystrytsya – Vedmezhyk Mountain – Doboshanka Mountain – Babyn Pohar Mountain – Maly Gorgan Mountain – Synyak Mountain – Village Mykulychyn	323			
S7	Ski resort « Bukovel » - Babyn Pohar Mountain – Maly Gorgan Mountain – Synyak Mountain – Alpine meadow Homyakiv – Village Mykulychyn	327			
S8	Ski resort «Bukovel» - Dovha Mountain - Ploska Mountain - Chorna Kleva Mountain - Bratkivska Mountain - Tataruka Mountain - Troyaska Mountain - Tourist center «Drahohrat» - Urban-tyne settlement Yasinya	333			

S9	Yablunytsky Pass – Velyka Kozmeska Mountain – Hoverla Mountain – Turkul Mountain – Village Luhy	339		
S10	Yablunytsky Pass – Velyka Kozmeska Mountain – Hoverla Mountain - Chorna Hora Mountain - Pip Ivan Mountain – Village Dilove	349		
S11	Village Voronenko – Velyka Kozmeska Mountain – Hoverla Mountain – Tourist center «Kozmeschyk» - Village Lazeschyna	355		
S12	Village Yablunytsya – Homyak Mountain – Synyak Mountain – Maly Gorgan Mountain – Ski resort «Bukovel»	359		
S13	Village Yablunytsya – Homyak Mountain – Huk waterfall – Village Mykulychyn	365		
S14	Village Mykulychyn – Yavirnyk Ridge – Village Yamna	369		
S15	Village Mykulychyn – Yahidna Mountain – Kunyklyva Mountain – Horde -Dobrokyivska Mountain – Urban-type settlement Vorohta			
S16	Village Mykulychyn – Chorny Pohar Mountain – Kytylivka Mountain - Kryvopillya Pass – Kostshytsya Mountain – Village Krasnyk	379		
S17	Village Yamna – Yavirnyk Ridge – Kruhloyavirnyk Mountain – Village Yamna	383		
S18	Town of Yaremche – Synyachka Mountain – Pirs-Dora Mountain – Village Dora	387		
S19	Town of Yaremche – Makovytsya Mountain – Town of Yaremche	391		
	Urban-type settlement Vorohta – Kukul Mountain – Village Voronenko	395		
S21	Tourist center "Zaroslyak" –Hoverla Mountain – Tourist center»Zaroslyak»	399		
S22	Tourist center "Zaroslyak" – Shpytsi Mountain - Lake Nesamovyte - Hoverla Mountain – Tourist center «Zaroslyak»	405		
	Tourist center "Zaroslyak" - Shpytsi Mountain - Lake Brebeneskul - Village Luhy	411		
S24	Tourist center "Zaroslyak" – Lake Nesamovyte - Hoverla Mountain – Tourist center "Zaroslyak"	415		
S25	Tourist center "Zaroslyak" – Shpytsi Mountain – Chorna Hora Mountain – Vaskul Gorge – Village Luhy.	421		
	Village Dzembronya – Smotrych Mountain – Chorna Hora Mountain – Village Dzembronya	425		
S27	Village Shybene – Lake Maricheyka – Chorna Hora Mountain – Smotrych Mountain – Village Dzembronya	429		
S28	Village Lazeschyna – Tourist center "Kozmeschyk" – Petros Mountain – Saddle "Peremychka" – Village Luhy	435		
S29	Village Lazeschyna – Hoverla Mountain – Petros Mountain – Urban-type settlement Yasinya	441		
S30	Village Lazeschyna – Tourist center «Kozmeschyk» – Tourist stop "Peremychka" – Hoverla Mountain – Chorna Hora Mountain – Village Luhy.	449		
S31	Urban-Type Settlement Yasinya – Petros Mountain – Alpine Meadow Shesa – Alpine Meadow Menchul – Village Kvasy	455		
S32	Toward the Lakes of the Svydovets Ridge	461		
S33	Urban-type settlement Yasinya – Alpine meadow Apshynets – Troyaska Mountain – Heryshaska Mountain – Tourist center "Drahobrat"– Urban-type settlement Yasinya	467		
S34	Urban-type settlement Yasinya – Village Chorna Tysa – Chorna Kleva Mountain – Ploska Mountain – Maly Gorgan Mountain – Homyak Mountain – Village Yablunytsya.	475		
S35	Village Bilyn – Blyznytsya Mountain– Tataruka Mountain – Source of river Chorna Tysa – Urban-type settlement Yasinya	483		
S36	Village Shybene – Chyvchyn Mountain – Vyhid Mountain – Chorna Hora Mountain -Village Shybene	489		
	Recommendations for tourists	492		
	Safety rules in the mountains	496		
	Data and Characteristics of 80 Routes in Guidebook	499		
	Geographical Coordinates of the Summits of the Carpathians	505		
	A Few Words about Oleg Yamalov	511		

- > Train station Volovets
- > Pliy Mountain
- > Velyky Verh Mountain
- > Shypit waterfall > Village Podobovets

Start of route	Train station Volovets, Volovets district, Transcarpathian region.
End of route	Village Podobovets, Volovets district, Transcarpathian region.
Length of route	18.8 km
Duration of route	8 hours
Summit heights	Velyky Verh Mountain - 1,598 m.a.s.l.
Max. vertical elevation from the start	1,094 m
Cumulative vertical gain	1,250 m
Distinct features of the route	The route follows, in part, along the Polonyna Borzhava Ridge. These parts are marked.
Coordinates of the starting point	Train station Volovets: N48° 42.822 E23° 11.067
Additional information	Wireless service and bus routes are available.

This hike will help you to get better acquianted with the Polonyna Borzhava Ridge, which is a chain of mountains linked by the devoid of forestation dips. The length of this ridge is approximately 50 km. The route covers a small part of this mountain chain towering over urban-type settlement Volovets and surrounding it villages of the Transcarpathian region.

The start of the route is the train station Volovets. The route starts at the train station Volovets next to which is the village bus station. You can easily get here by train or by bus. The regional center itself is situated near the major highway E50 M06, Kyiv-Lviv-Uzhhorod. To get to the center of urban-type settlement Volovets, you must use highway T0718 which starts next to the police checkpoint near village Nyzhni Vorota (10 km).

Start your hike along the tracks to the west of the train station. In 300 meters, turn left, pass under the railway bridge and follow the street to the south in the direction of the mountains. At the far side of the settlement, a gravel road begins; further on, the mountain roads and trails split in different directions.

1.5 km - Fork at the far side of the village (N48°42.304 E23°11.274), 553 m.a.s.l. To the right, a road leads to the Temnatyk Mountain, route E7. The landmark is the second turn from the village store. Continue straight.

2.6 km - Fork (N48°41.919 E23°11.813), *561 m.a.s.l.* To the left across the stream is a road leading to the summit of the Pliy Mountain; straight ahead is a trail that allows you to cut the length of the route by 1.2 km. The road to the summit is rather flat, but the trail is rather steep, so, in rainy weather, it is the road that is recommended. The hike follows the road to the left and across the stream, azimuth 155°. The main road continues in the direction of the gorge. Follow the road which ascends steeply to



6.6 km - Fork at the turn of the road (N48°40.642 E23°11.687), 1074 m.a.s.l. The path-shortcut, the start of which is at 2.6 km, is adjacent on the right. The road turns sharply south.

7.0 km - Road split (N48°40.456 E23°11.852), 1142 m.a.s.l. Continue on the road uphill, azimuth 147°. To the left, direction 114°, at the traverse, is a road which circles the summit of the Pliy Mountain. In 100 m, to the right, is a mountain frontage road which allows the structures at the top of the mountain to be well supplied.

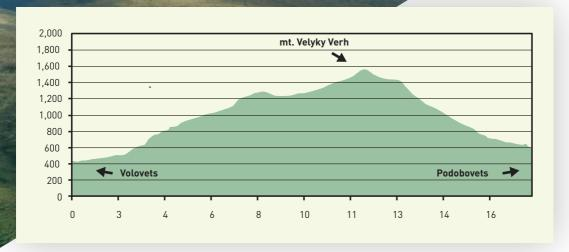
8.0 km - Pliy Mountain summit (N48°40.016 E23°11.881), 1330.5 m.a.s.l. At the summit, there are some buildings, and meteorological and communications structures. From here, the view of the beginning of the Polonyna Borzhava Ridge is spectacular. You can see the nearby summits: Temnatyk – (296°, 2.3 km), Stiy – (185°, 5 km), and Velyky Verh – (131°, 3.1 km). Descend in the direction of 190°.

8.3 km - Fork at the bottom of descent (N48°39.851 E23°11.805), *1302 m.a.s.l.* Go left in the direction of 134°.

 $9.7 \, \mathrm{km}$ - Crossroads (N48°39.437 E23°12.682), $1293 \, \mathrm{m.a.s.l.}$ Here, in the dip, another road crosses this road and goes left and downhill to village Podobovets and, to the right, into the gorge. Go straight and uphill, azimuth 110°.

11.1 km - Fork (N48°39.008 E23°13.590), *1485 m.a.s.l.* The trails run traverse-like in many directions: right to the Stiy Mountain and left to village Podobovets. Go straight to the summit of the Velyky Verh Mountain azimuth 141°.

11.6 km - Velyky Verh Mountain summit (N48°38.857 E23°13.775), 1598 m.a.s.l. The very mountain is located at the T-like intersection of the Polonyna Borzhava Ridge. At the highest point of the summit is a geodesic triangulation mark in the form of a metal pyramid, about 4 meters high. The summit is covered with alpine grass and blueberry bushes. From the top, to the north, is a panoramic view of the Rypynka river valley, and, beyond the valley, stretch the Beskyd ridges. From here, almost all major summits of the ridge can be observed: Play – (311°, 3.1km), Temnatyk – (305°, 5.4 km), Stiy – (224°,



4 km), Magura – (126°, 5.3 km), and Gymba – (119°, 3.3 km). Continue your way along the spur in the direction of Shypit waterfall, direction 34°.

12.3 km - Top of the stone ledge on the spur (N48°39.156 E23°14.135), 1476.5 m.a.s.l.


13.4 km - Crossroads of the trails (N48°39.388 E23°14.920), 1247 m.a.s.l. A traverse path going to the left to village Podobovets will cross the trail. Shypit waterfall is located in the direction of 96°. Continue in the direction of 79°.

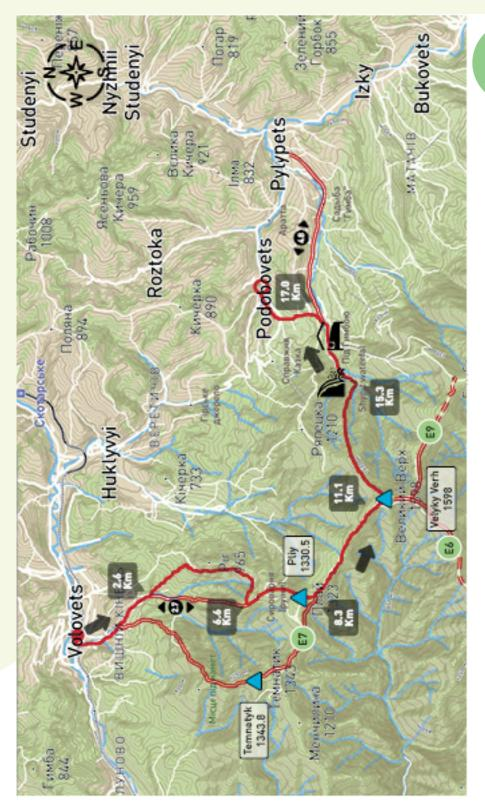
15.3 km - Shypit waterfall (N48°39.303 E23°16.103), *815 m.a.s.l.* The waterfall was formed on the site of the Paleogene sandstone and grit release with some thin layers of shale. Shypit waterfall is very famous and popular among the tourists and informal recreational groups. For the past 10 years, annually, near the waterfall, an informal festival is organized and attended by the representatives of various subculture groups from all over Ukraine and other countries, former member-states of the Soviet Union. Every year, from July 7 to July 10, people celebrate the colorful, steeped in local customs and folklore Festival of Ivan Kupala.

16.8 km - Bridge, fork, tourist complex «Pylypets» (N48°39.615 E23°17.057), 684 m.a.s.l. Here, you will find a coffee shop, restaurants, ski lifts and hotels, among which the new, four-star hotel «Grand Hotel Pylypets».

17.0 km - Split in the highway (N48°39.650 E23°17.203), 680 m.a.s.l. You will have to go left to village Podobovets, azimuth 48°, and the gentle descent through the village. Straight ahead is an asphalt road to village Pylypets. The central highway and the bus stop are at the distance of 5 km. For local attraction lovers: In village Podobovets, you can visit the Church of Saint Nikolas the Wonderworker (1785).

In village Pylypets, access highway T0718 and the bus station served by many bus routes. The route ends here. From here, you can get to urban-type settlement Volovets (western direction) where there are railway and bus stations, and to urban-type settlement Mizhhirya (eastern direction) where there is a bus station as well.





E3

18.8км